

## DCR Watershed Protection Program Updates

### **MWRA Advisory Board**

**February 15, 2024** 

John Scannell, Director

Division of Water Supply Protection



## Watershed Protection Program

### Watershed Activities guided by the 5year Watershed Protection Plan

- New Plan approved by DEP in June 2023
- Adopted July 2023
- Plan covers FY 24-28





- Land Acquisition
- Watershed Preservation Restrictions
- Land Management
- Wildlife Management
- Public Access Management
- **Watershed Security** 
  - Infrastructure
- Watershed Protection Act
- Education and Outreach
- Water Quality and Hydrologic Monitoring
  - **Watershed Monitoring and Assessment**
  - **Aquatic Invasive Species**
  - **Wastewater Management**
- **Stormwater Management**
- **Emergency Response**
- GIS



# Recent and Ongoing Highlights\Updates

- Hiring
- Salt Program
- Public Access Plans
- Forestry
- GIS Accomplishments
- Climate Vulnerability Assessment
- Pottapaug Invasive Plant
- Quabbin Park Deer Hunt



## **Hiring Success**

- Finally at a place where we are just backfilling vacancies as they arise.
- Thankful for all the support and to the amazing efforts of our hiring managers and EEA Human Resources staff
- FTE:
  - Full-staff = 151
  - Current = 148



## Salt Reduction Program



## Two New Videos on Making Salt Brine and Use of Salt

https://www.mass.gov/info-details/dcrwatershed-system-salt-reduction

Lots of Media coverage

- Globe
- Governor asked questions about use at her home





# Other Education and Training

- Concentrated effort on DCR educational programs to include additional messaging on the dangers of salt use and promote behavioral changes that would reduce use
- "Salt Smarter" information poster for kiosks and online
- Changing public expectations is a necessary component of long-term success
- Reducing salt does not mean reducing public safety!





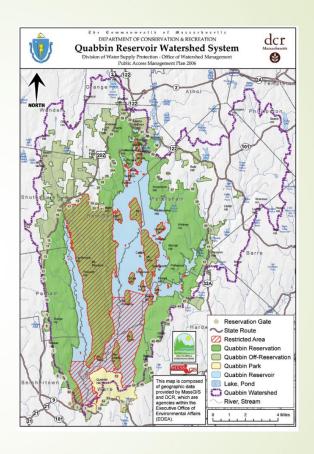
## Salt Reduction Grant Program

- 4<sup>th</sup> year of grants aimed at Wachusett watershed towns
- Intent is to start towns on path to better practices
- Total grant distribution of \$199,000 on 12 grants to date.

### **Public Access Management Plans**



- Each of the 4
   watersheds has a
   Public Access
   Management Plan
- Plans are updated every 10 years
- Plans identify what activities recreational activities are allowed\not allowed on watershed lands, where each can occur, the threats from activities





- Ware River Plan Update finally complete
  - Process began in summer 2018
  - Lots of work with stakeholder groups
  - Re-initiated in Fall 2022.
  - Plan finalized Fall 2023
- Wachusett Plan Update complete Spring 2023





- Ware River Plan Improvements
  - Hours of Access: Watershed no longer open 24/7. Dawn to dusk
  - Trails consolidated to eliminate redundant trails and makes trails multi-use.
  - Only 2 group horse ride permits annually
  - Number of road miles open to vehicles reduced from 18 to 8.
  - Comet Pond swimming, including open water swimming, allowed from Beach only
  - Long Pond large motor permits reduced to 50

# Forests as Climate Solutions Update

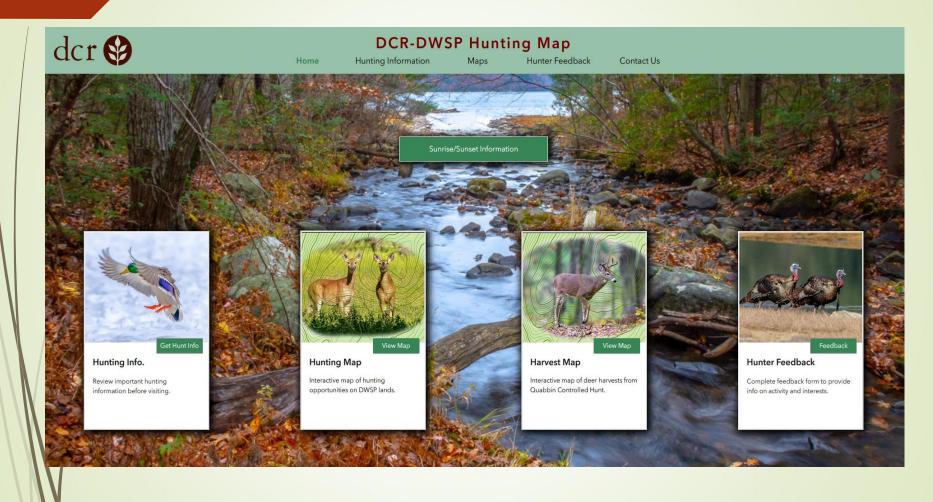
- Climate Forestry Committee issued Report in late December
- EEA and its Agencies are developing "response" to the recommendations
- DCR is reviewing paused projects for consistency and expects to move forward in early spring



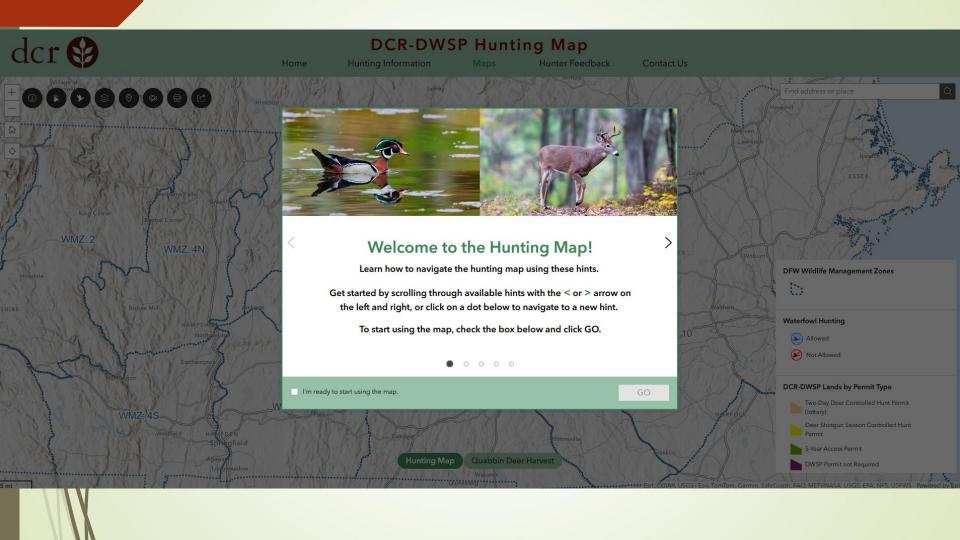
## **GIS Project Highlights**

- Two new public-facing applications:
  - Hunter App
  - Public Access App coming in Spring
  - **EQA staff tools**











dcr 🚱

#### **DCR-DWSP Hunting Map**

Home Hunting Information

Maps Hunter Feedback

Contact Us

Harvest Reporting



#### Thank you for your interest and participation in hunting/trapping on DWSP watersheds!

Permit Info

The DCR - Division of Water Supply Protection (DWSP) owns, protects and manages over 140,000 acres across the Quabbin, Ware River, Wachusett and Sudbury watersheds, with the goal of protecting the excellent source water that provides drinking water for over 3 million people in 51 communities across the Commonwealth.

Sports men and women play a significant role in helping to protect water quality on the watersheds, and hunting/trapping is important for the management and conservation of wildlife and natural resources. Of particular interest to the watersheds is deer management; deer hunting helps reduce impacts from over browsing of tree seedlings and saplings, which can impact the forests' ability to regenerate. Keeping the deer population at a sustainable level helps to promote a healthy, resilient, and diverse forest that continuously protects water quality by reducing erosion, and filtering sediments, nutrients and pollutants. While we put much of our focus on deer hunting, many other game species can be hunted/trapped in designated areas of the watersheds.

The Division of Fisheries and Wildlife (MassWildlife) hunting regulations are in place on DWSP properties. Please refer to the MassWildlife Hunting Regulations website for annual license requirements, bag limits, hunt dates and other pertinent information. Additional rules are in place on DWSP lands to protect the watershed resources. These DWSP rules may change over time to accommodate adjustments in watershed access plans, land management plans, and an adaptive wildlife management approach.

#### Waterfowl Hunting:

Due to 313 CMR 11.00 bodily contact with surface waters are prohibited in the watersheds. This restricts the ability of a hunter to retrieve his or her game. Therefore, in most cases, waterfowl hunting is not allowed on DWSP property. However, there are some limited opportunities to waterfowl hunt on DWSP property. Please visit the **Hunting Map** for these locations.

Please refer to the DWSP hunt website for the most up-to-date information about hunting, trapping, and the access permits required for these activities on DWSP lands. Some general information about permits is on the Permit Info tab.

#### Access Hours

Access on DWSP property is one hour before sunrise to one hour after sunset. This will be strictly enforced.

#### Please be respectful of our neighbors while hunting on DWSP lands. Hunting setbacks are:

- 150 feet from any state or hard surfaced road
- 500 feet from any occupied dwelling
- · or as designated on the Hunting Map

These setbacks are areas where possession of a loaded firearm or hunting by any means is prohibited, except as permitted by the owner or occupant of the dwelling.







#### **DCR-DWSP Hunting Map**

Home

Hunting Information

Maps

Hunter Feedback

Contact Us



Thank you for providing feedback about the DCR Water Supply Hunts.

Please let us get some information about where and what you hunt. This information provides the DCR-DWSP Natural Resources section with information about hunter activity and interests in the watersheds.

Which watershed are you hunting in?\*

Please select one option; if you hunt in multiple DCR Water Supply properties, please choose the one you visit most frequently, or please submit another survey for each watershed you hunt in.

-Please select

Is this your first time hunting on DCR Water Supply property?\*

Yes

No

What game do you hunt for on DCR Water Supply property?\*

Please select all game species which you are targeting during your hunts on Water Supply property.

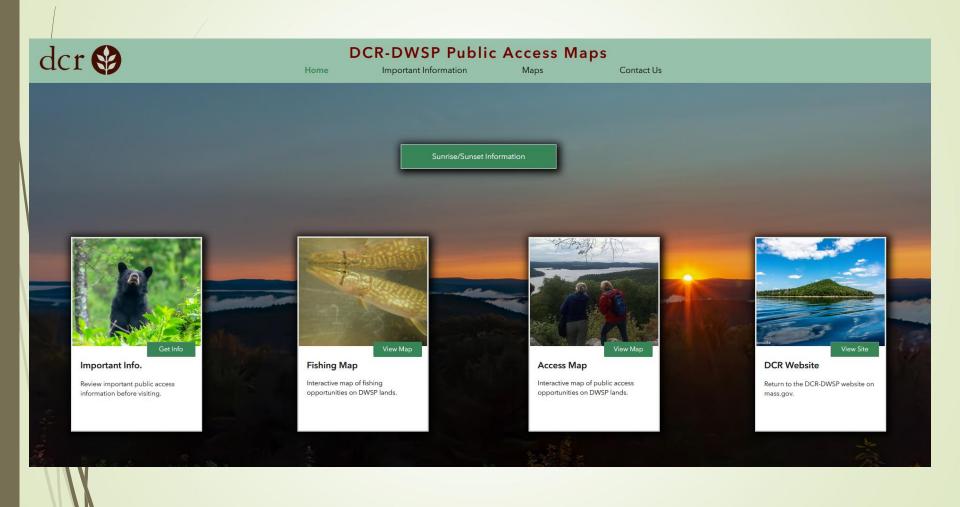
If you are interested in providing feedback on this website, the maps, or any other aspect of

Click the check box to the left of the species to select it.

Do you have feedback for DCR-DWSP?\*

-Please select-









#### **DCR-DWSP Public Access Maps**

General Info

Home Important Information

Maps

Contact Us

Permit and License Info

Aquatic Invasive Species



The DCR - Division of Water Supply Protection (DWSP) owns, protects and manages over 140,000 acres across the Quabbin, Ware River, Wachusett and Sudbury watersheds, with the goal of protecting the excellent source water that provides drinking water for over 3 million people in 51 communities across the Commonwealth.

#### Dogs:

There are **no dogs** allowed on most DWSP lands, however they are allowed in the Ware River Watershed. We have created a list of alternative dog-friendly locations to help you find somewhere to walk your canine friend, which you can find **here**.

#### Access Hours:

Access on DWSP property is one hour before sunrise to one hour after sunset. This will be strictly enforced.

#### Winter Access:

Starting in late fall or early winter and running through early spring, some Quabbin Park and Ware River roads may be closed due to unsafe driving conditions or snow.

#### Please be respectful while visiting DWSP lands:

- Please respect our neighbors by not trespassing on private property.
- Please stay on trails and roads do not create an illegal trail as this poses a risk to others getting lost, and negatively impacts water quality.

#### Hunting:

These maps do not include information on hunting or trapping; for more information about hunting or trapping on DWSP lands, please visit our website or the Hunting Map for more information.

NO Service, NO Problem - Take the DWSP Public Access Map and Fishing Map with you!

Using the free app - ArcGIS Field Maps - you can download a copy of the Public Access and/or Fishing Maps to take with you on your mobile device. This is great when you are planning to recreate somewhere remote that has **no cell service** (like the Quabbin or Ware River watersheds). Click here to learn how!

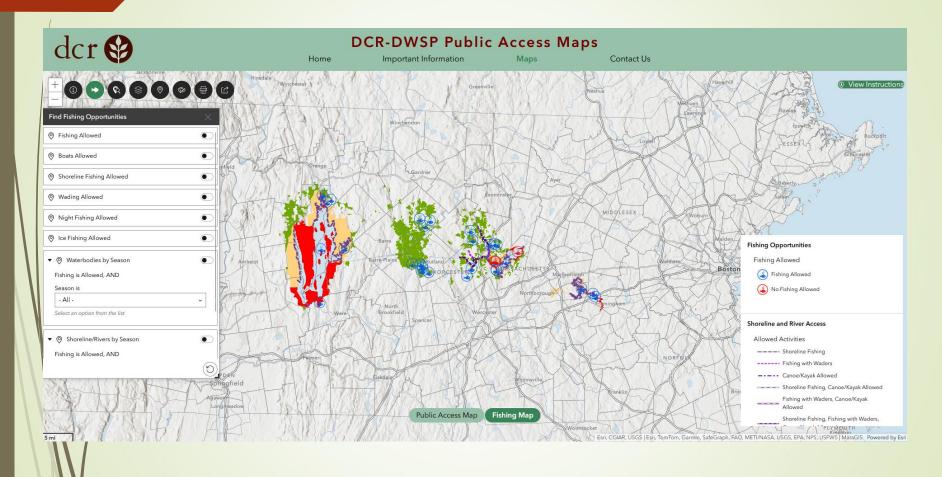
Disclaimer: The data in this map is provided for informational and planning purposes only. It is not intended to be used for authoritative definition of legal boundaries, and the user should understand that parcel representations generally are not based on property surveys. The Commonwealth of Massachusetts, DCR, and DWSP assume no responsibility for loss or damage incurred as a result of any user's reliance on this data; DWSP are not responsible for the misuse or misrepresentation of the data presented in these maps. Components of this map are amended regularly. All maps and other material provided herein are protected by copyright. Permission is granted to copy and use the materials herein.



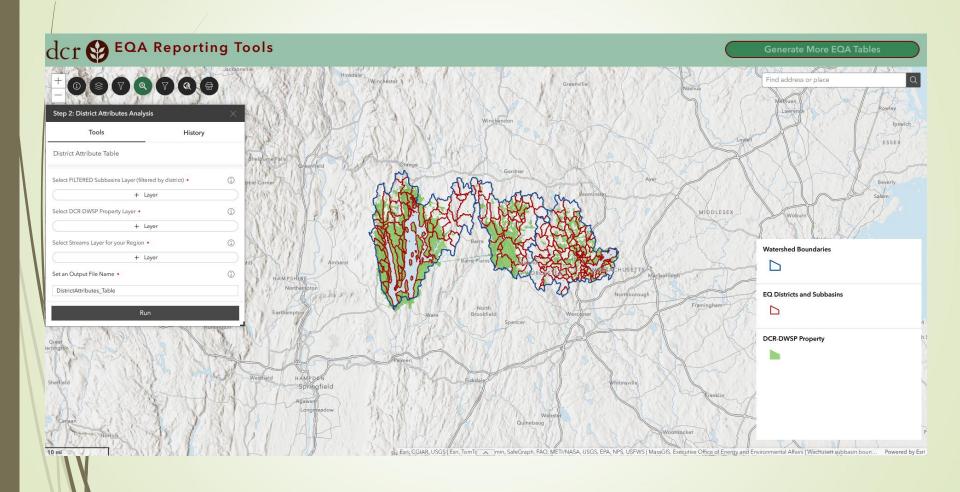














## DWSP Climate Vulnerability Assessment



### **CCVA Project Objectives:**

•Identify and assess the condition of DWSP forest and othe natural assets.

 ponds, rivers, streams, aquifers, and other associated upland features such as soils, watershed forests, and wetlands

•Evaluate the vulnerability of watershed forests and other natural assets in the context of the exposure to extreme weather and climate effects, and adaptive capacity.

- Develop a methodology(s) for analyzing the vulnerability of assets to risk projections.
  - precipitation, temperature, extreme weather (snow, ice, wind), wildfire, drought, landslides, ar other available projections.

Based on the 2020 Asset Management Framework for Forested and Natural Assets report by the Water Research Foundation



Overall Goal: This project will proactively identify the vulnerability of forest and other natural assets at the sub-watershed scale under future climate scenarios.

- The Division will implement a multi-phase asset management planning approach with the ultimate goal of finding opportunities to:
  - Enhance forest and other natural asset resilience.
  - Implement climate adaptation strategies.
  - Guide the prioritization of capital planning decisions and designs.

#### Timeline:

- Identify and assess the condition of DWSP forest and other natural assets (Phase 1). Complete by June 30th 2024.
- Model vulnerability and estimate costs and qualitative consequences of water quality under future conditions. (Phase 2) Complete by June 30th 2025.



# Pottapaug Invasive Plant Discovery





# Swollen Bladderwort discovered May 2023

- DCR biologists did some survery for plant followed by 2 days of hand-harvesting of plants
- Launching of private boats halted over concerns about spread of plant in June
- MWRA contractor came on board and did 2 days of hand harvesting
- Spring is best time to identify and pull plants
- DCR developing a plan over winter
- MWRA contract will return in Spring

### **Quabbin Park Deer Hunt**

- Hunt needed to all for forest regeneration in Park
- Deer estimates exceed 50 deer/sq mi. Desired is under 20 deer/ sq mi
- Proposed hunt in 2019. Halted due to legislative inquiry
- Finally held 2-day deer hunt in Quabbin Park in December.
- Hunt will be annual until number drop to reasonable levels
- Very successful:
  - 72 hunters
  - 37 deer taken (32 female)



## Questions?